

location plan

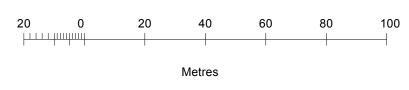
Rev:	Note:	Date:	١
			[
			ŗ
] [
			1
	Rev:	Rev: Note:	Rev: Note: Date:

Notes:

Do not scale from the drawing for other than planning purposes, all sizes to be confirmed on site before construction.

The copyright of this drawing is retained by Concept Design & Planning LLP.

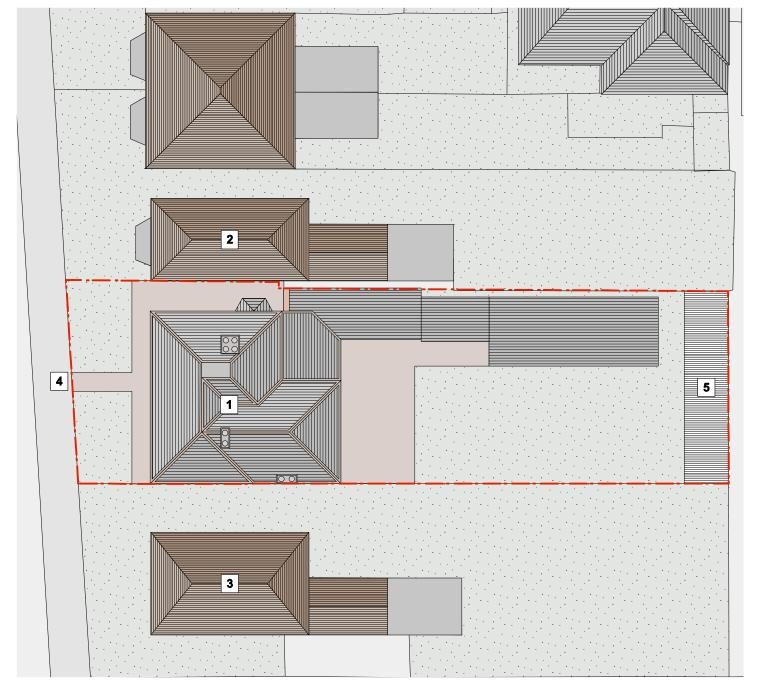
The site drawing is reproduced under the limited licence of the Ordnance Survey and cannot be reproduced.



Project:	106 Waterloo Road	Drawn by: RL
Drawing:	Location Plan	Checked by: RW
Drawing No:	C12/039.01	Revision: *
Scale:	1:1250 @ A3	Date: March 2012



t. 02380331010



existing site plan

Rev:	Note:	Date:	
			ĺ

Notes:

Do not scale from the drawing for other than planning purposes, all sizes to be confirmed on site before construction.

The copyright of this drawing is retained by Concept Design & Planning LLP.

The site drawing is reproduced under the limited licence of the Ordnance Survey and cannot be reproduced.



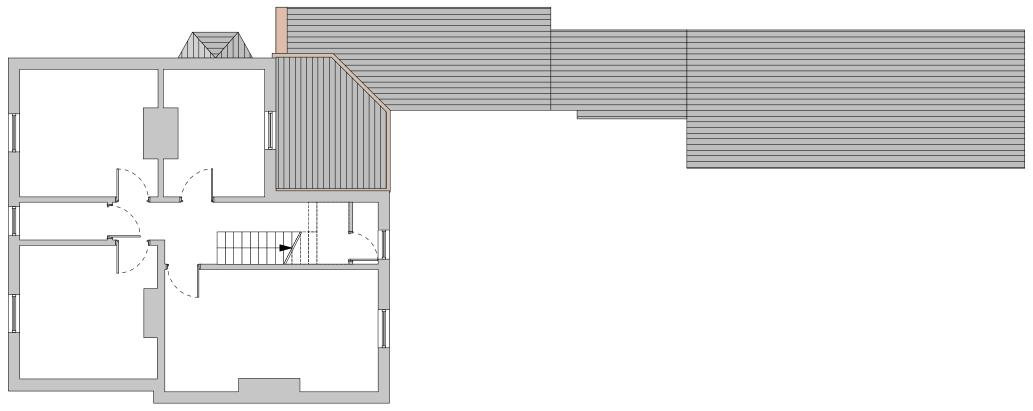


Key t	o existing site plan:	
1	Site - 106 Waterloo Road	
2	104a Waterloo Road	
3	108 Waterloo Road	
4	pedestrian access to site	
5	existing out building	
	5 existing out building	
	application site boundary	
	concrete / hardstanding	
()	planting	
	roof to buildings	
	roof to buildings	

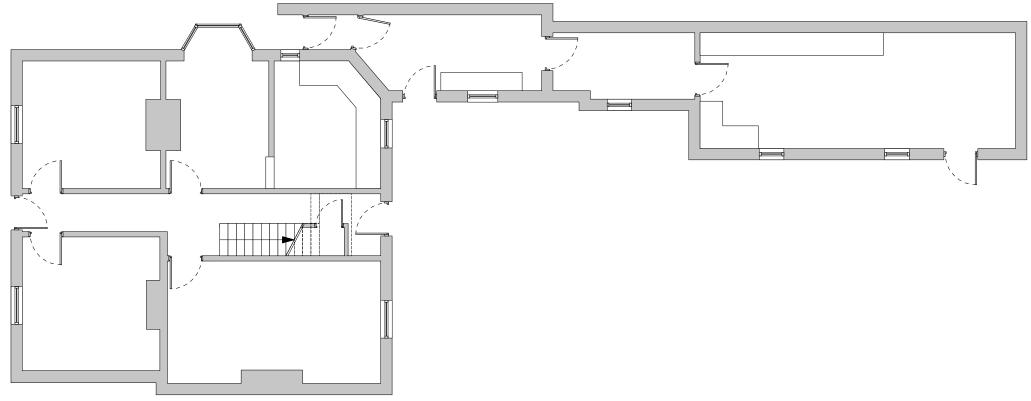
Project:	106 Waterloo Road	Drawn by:
Drawing:	Existing Site Plan	Checked by: RW
Drawing No:	C12/039.02	Revision: *
Scale:	1:200 @ A3	Date: March 2012



t. 023 8033 1010

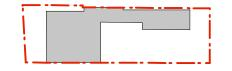


existing first floor plan



existing ground floor plan

Rev:	Note:	Date:	Notes:
			Do not scale from the drawing for other than planning purposes, all sizes to be confirmed on site before
			construction.
			The copyright of this drawing is retained by Concept Design & Planning LLP.
			The site drawing is reproduced under the limited licence of the Ordnance Survey and cannot be reproduced.

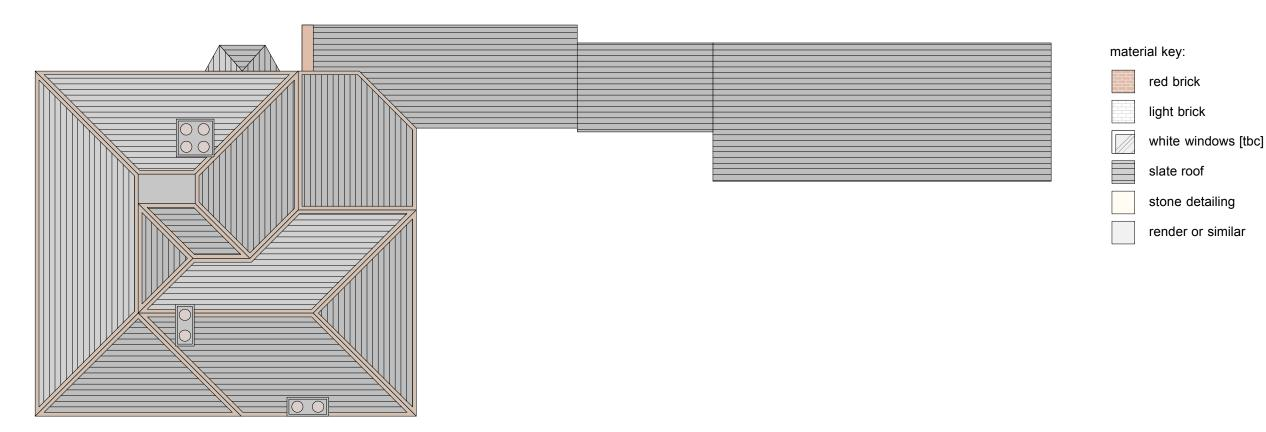




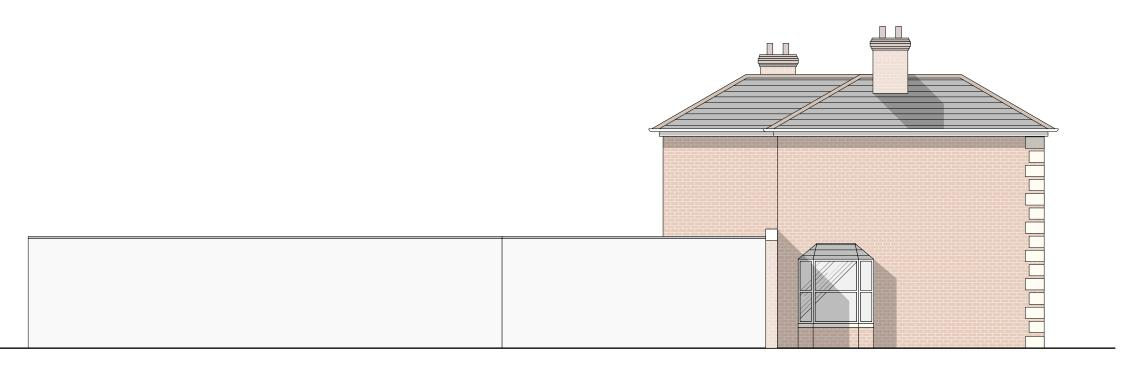
Project:	106 Waterloo Road	Drawn by: RL
Drawing:	Existing Plans	Checked by: RW
Drawing No:	C12/039.03	Revision: *
Scale:	1:100 @ A3	Date: March 2012



t. 023 8033 1010



existing roof plan



existing east elevation

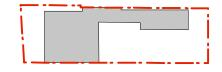
Rev:	Note:	Date:	١
			p
			C
			Т
			Ī
			,

Notes:

Do not scale from the drawing for other than planning purposes, all sizes to be confirmed on site before construction.

The copyright of this drawing is retained by Concept Design & Planning LLP.

The site drawing is reproduced under the limited licence of the Ordnance Survey and cannot be reproduced.





Project:	106 Waterloo Road	Drawn by:
	100 Waterioo Road	, RL
Drawing:	Existing Roof/Elevation	Checked by: RW
Drawing No:	C12/039.04	Revision: *
Scale:	1:100 @ A3	Date: March 2012



t. 023 8033 1010



existing west elevation



existing south elevation

exisitng north elevation

	Rev:	Note:	Date:	Notes:
				Do not scale from the drawing for other than planning purposes, all sizes to be confirmed on site before
				construction.
				The copyright of this drawing is retained by Concept Design & Planning LLP.
-				The site drawing is reproduced under the limited licence
				of the Ordnance Survey and cannot be reproduced.

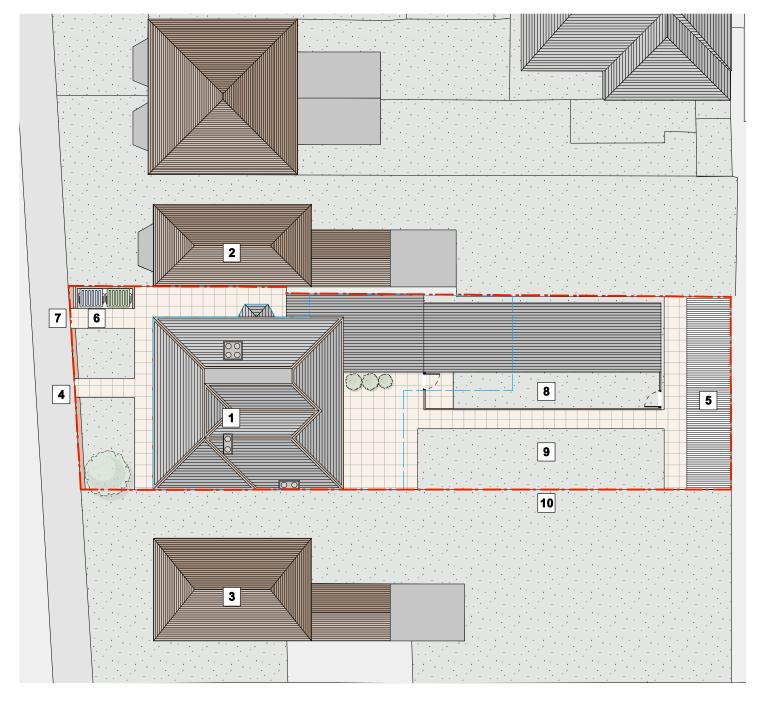




1		1
Project:	106 Waterloo Road	Drawn by: RL
Drawing:	Existing Elevations	Checked by: RW
Drawing No:	C12/039.05	Revision: *
Scale:	1:100 @ A3	Date:March 2012



www.conceptdp.co.uk



proposed site plan

Rev:	Note:	Date:	

Notes:

Do not scale from the drawing for other than planning purposes, all sizes to be confirmed on site before construction.

The copyright of this drawing is retained by Concept Design & Planning LLP.

The site drawing is reproduced under the limited licence of the Ordnance Survey and cannot be reproduced.



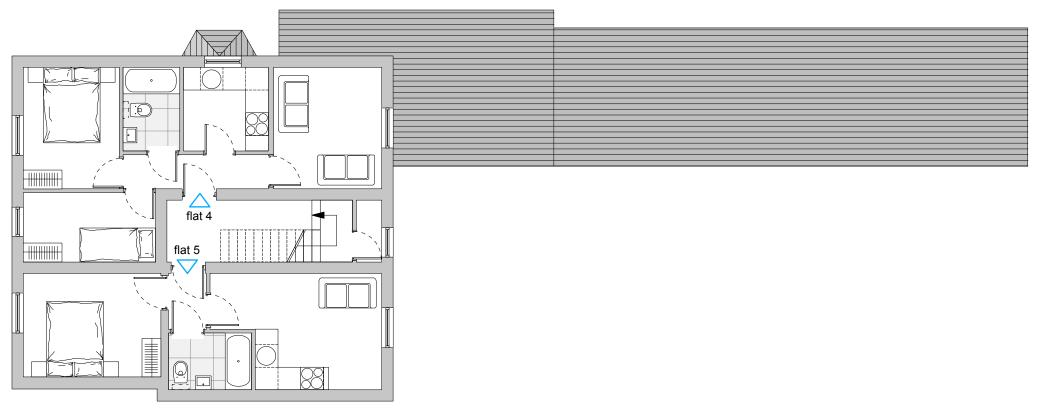


Key t	Key to proposed site plan:		
1 Site - 106 Waterloo Road			
2	104a Waterloo Road		
3	108 Waterloo Road		
4	pedestrian access to site		
5	existing out building utilised as cycle storage		
6	proposed low level refuse store		
7	proposed pedestrian access to site [refuse collection]		
8	private amenity for 3 bedroom flat @ 25sq/m		
9	shared amenity @ 85sq/m		
10	close boarded fence or similar to boundary		
	application site boundary		
	outline of approved application 11/00441/FUL		
	concrete / hardstanding		
	planting		
	roof to buildings		
	roof to buildings		

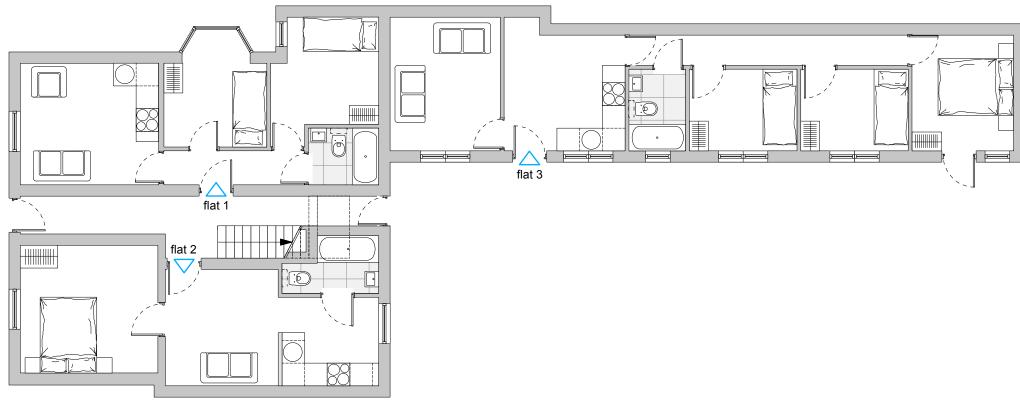
Project:	106 Waterloo Road	Drawn by:
Drawing:	Proposed Site Plan	Checked by: RW
Drawing No:	C12/039.06	Revision: *
Scale:	1:200 @ A3	Date: March 2012



t. 023 8033 1010



proposed first floor plan



proposed ground floor plan

Rev:	Note:	Date:	Notes:
			Do not scale from the drawing for other than planning purposes, all sizes to be confirmed on site before construction.
			The copyright of this drawing is retained by Concept
			Design & Planning LLP.
			The site drawing is reproduced under the limited licence of the Ordnance Survey and cannot be reproduced.





Project:	106 Waterloo Road	Drawn by:
Drawing:	Proposed Plans	Checked by: RW
Drawing No:	C12/039.07	Revision: *
Scale:	1:100 @ A3	Date: March 2012

accommodation schedule

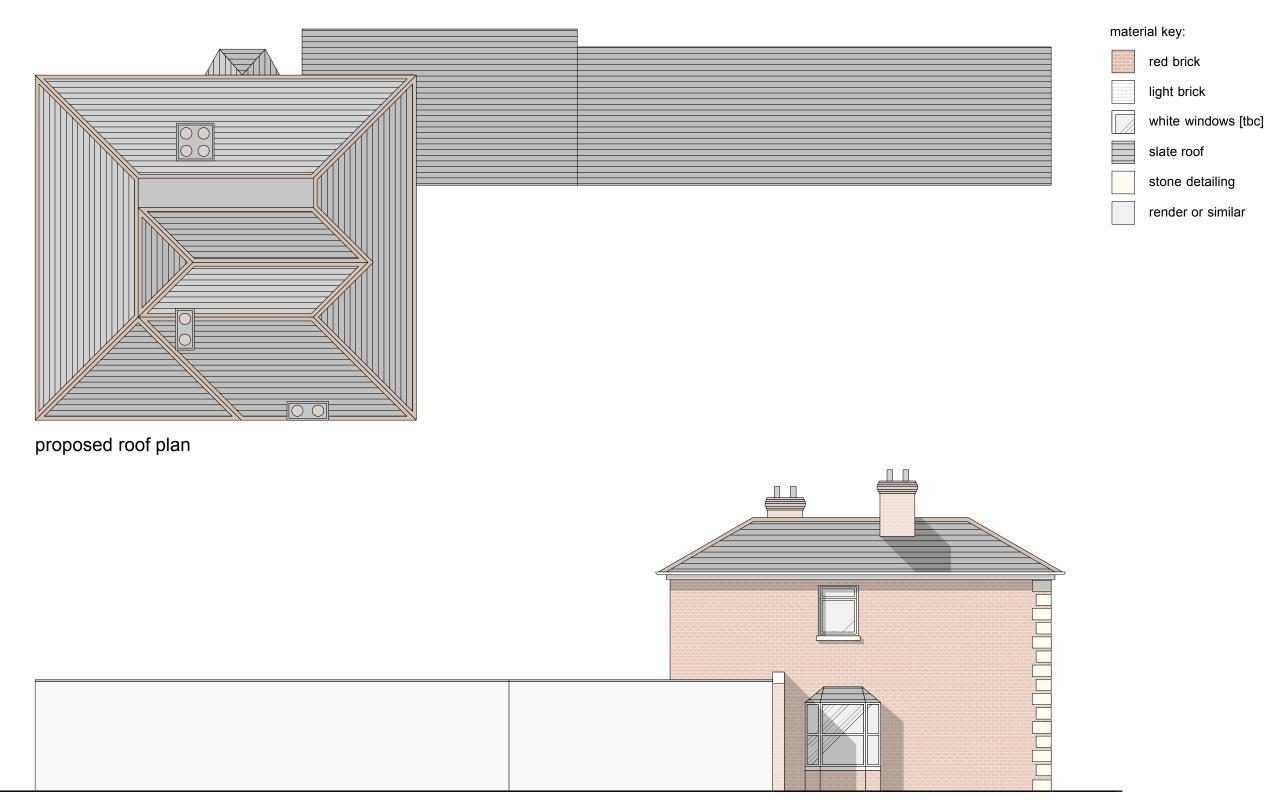
flat 1 - 2 bedroom flat @ 35sq/m flat 2 - 1 bedroom flat @ 32sq/m flat 3 - 3 bedroom flat @ 53sq/m flat 4 - 2 bedroom flat @ 39sq/m flat 5 - 1 bedroom flat @ 28sq/m



t. 023 8033 1010

e. studio@conceptdp.co.uk

www.conceptdp.co.uk



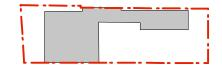
proposed east elevation

Rev:	Note:	Date:	Notes:
			Do not scale from the purposes, all sizes to l
			construction.
			The copyright of this d
			Design & Planning LLI
			The site drawing is rep
			of the Ordnance Surve

Do not scale from the drawing for other than planning purposes, all sizes to be confirmed on site before construction.

The copyright of this drawing is retained by Concept Design & Planning LLP.

The site drawing is reproduced under the limited licence of the Ordnance Survey and cannot be reproduced.





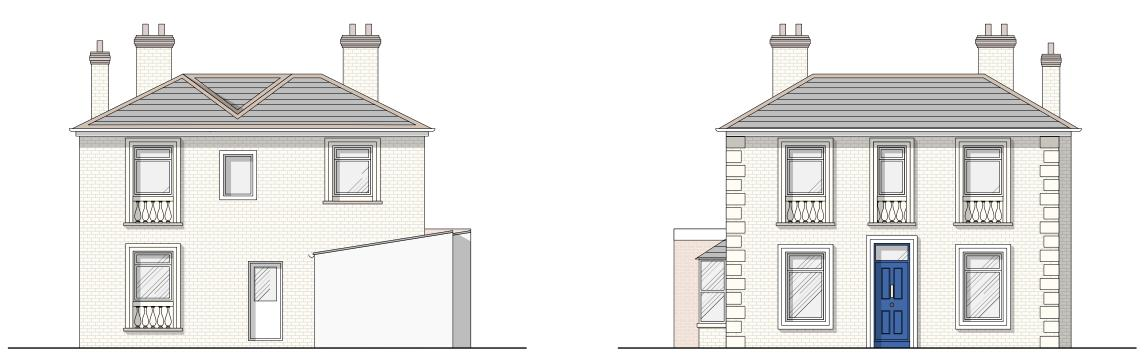
1			1
Р	roject:	106 Waterloo Road	Drawn by: RL
D	rawing:	Proposed Roof/Elevation	Checked by: RW
D	rawing No:	C12/039.08	Revision: *
S	Scale:	1:100 @ A3	Date: March 2012



t. 023 8033 1010



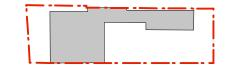
proposed west elevation



proposed south elevation

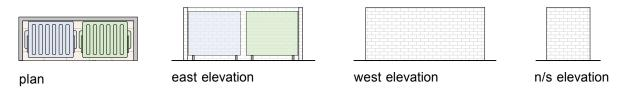
proposed north elevation - [no change]

Rev:	Note:	Date:	Notes:
			Do not scale from the drawing for other than planning purposes, all sizes to be confirmed on site before
			construction.
			The copyright of this drawing is retained by Concept Design & Planning LLP.
			The site drawing is reproduced under the limited licence
			of the Ordnance Survey and cannot be reproduced.

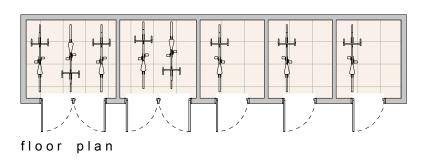



Project:	106 Waterloo Road	Drawn by:
Drawing:	Proposed Elevation	Checked by: RW
Drawing N	o: C12/039.09	Revision: *
Scale:	1:100 @ A3	Date: March 2012





refuse store



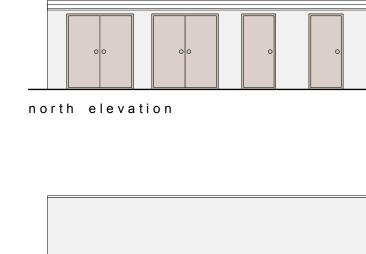



Notes:

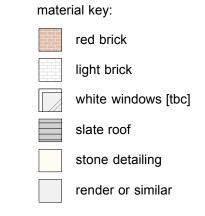
roof plan

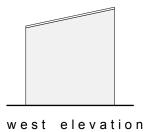
Note:

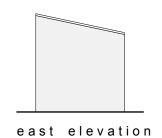
cycle store











Do not scale from the drawing for other than planning purposes, all sizes to be confirmed on site before construction.
The copyright of this drawing is retained by Concept Design & Planning LLP.
The site drawing is reproduced under the limited licence of the Ordnance Survey and cannot be reproduced.





1		I I
Project:	106 Waterloo Road	Drawn by:
Drawing:	Cycle and refuse store	Checked by: RW
Drawing No:	C12/039.10	Revision: *
Scale:	1:100 @ A3	Date:March 2012



www.conceptdp.co.uk